

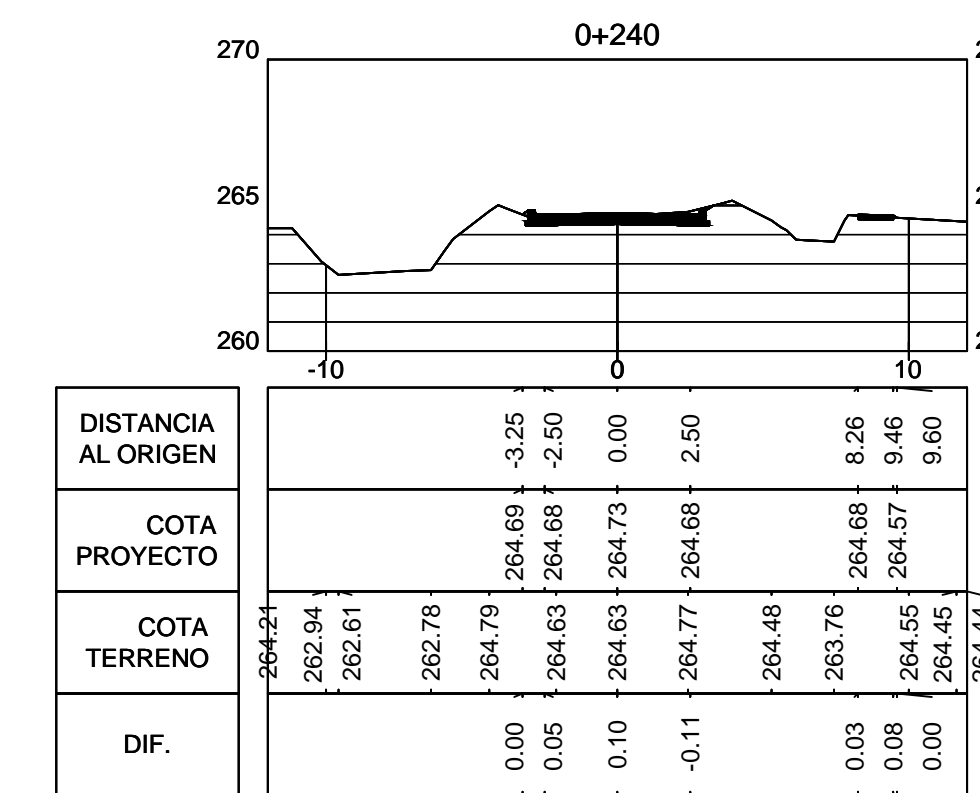
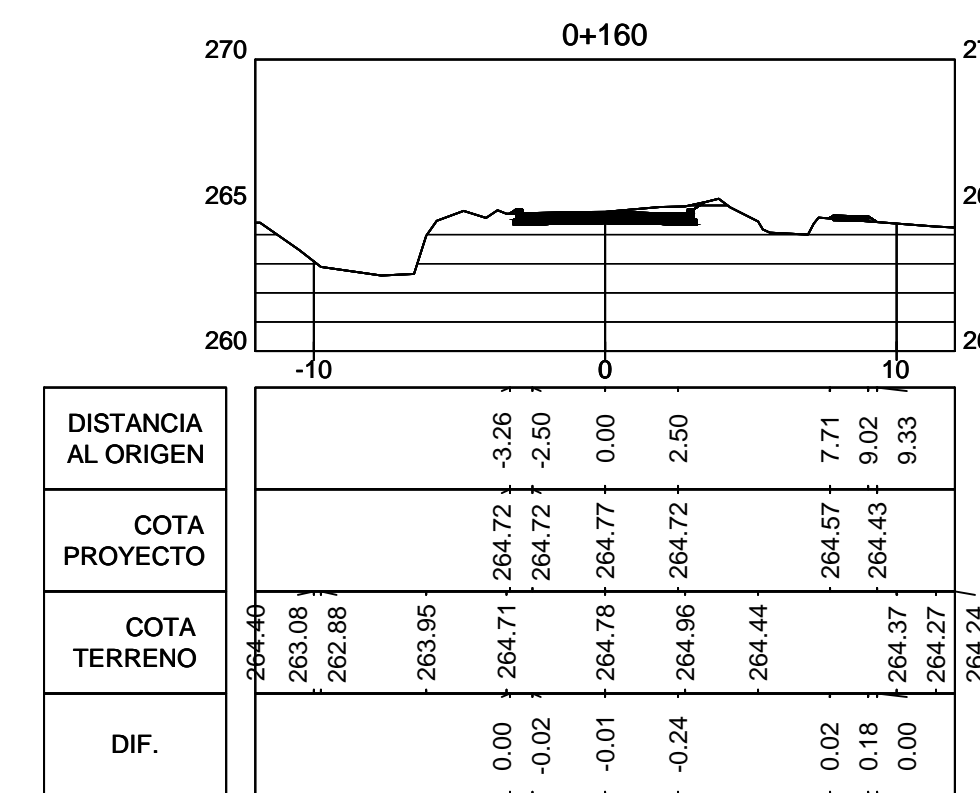
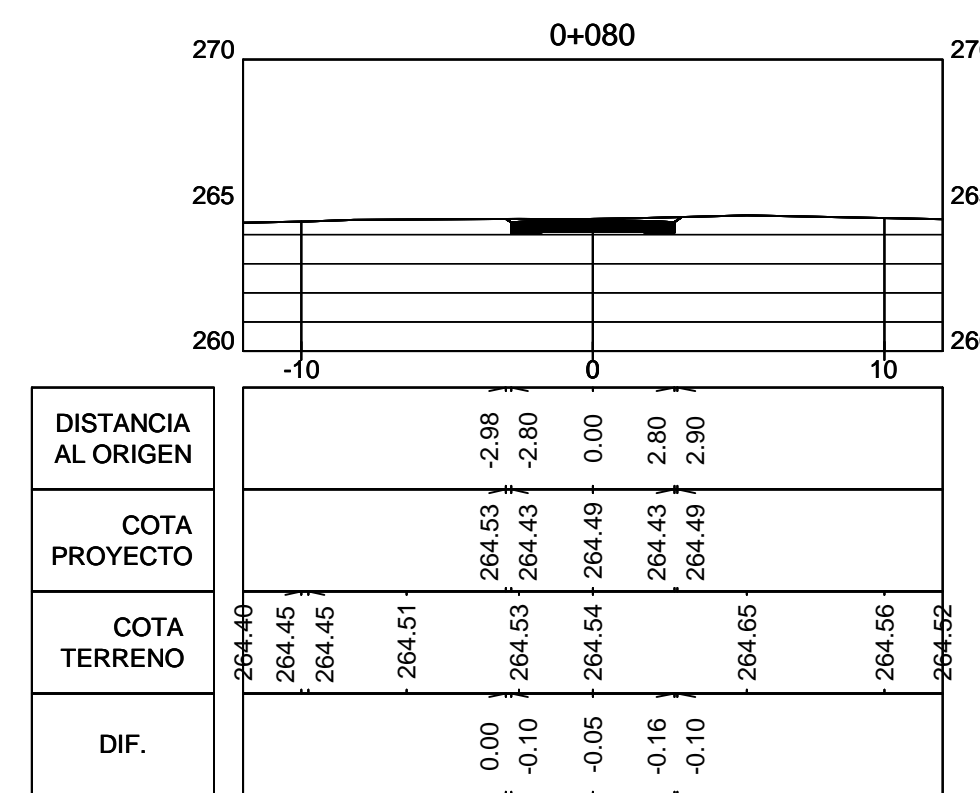
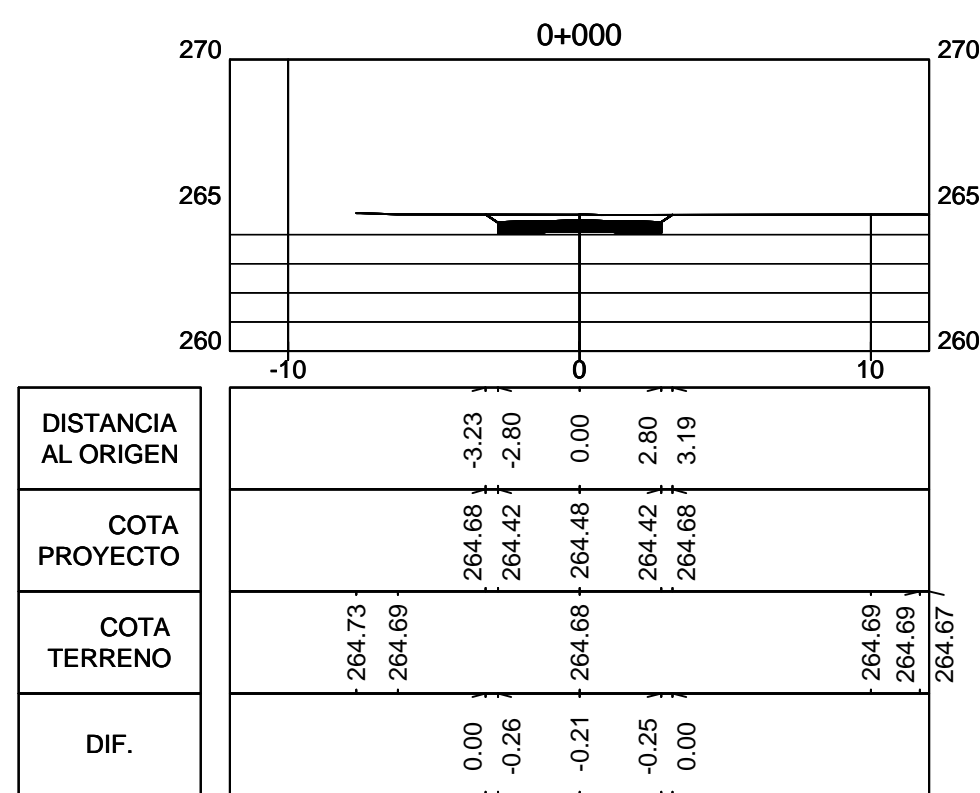
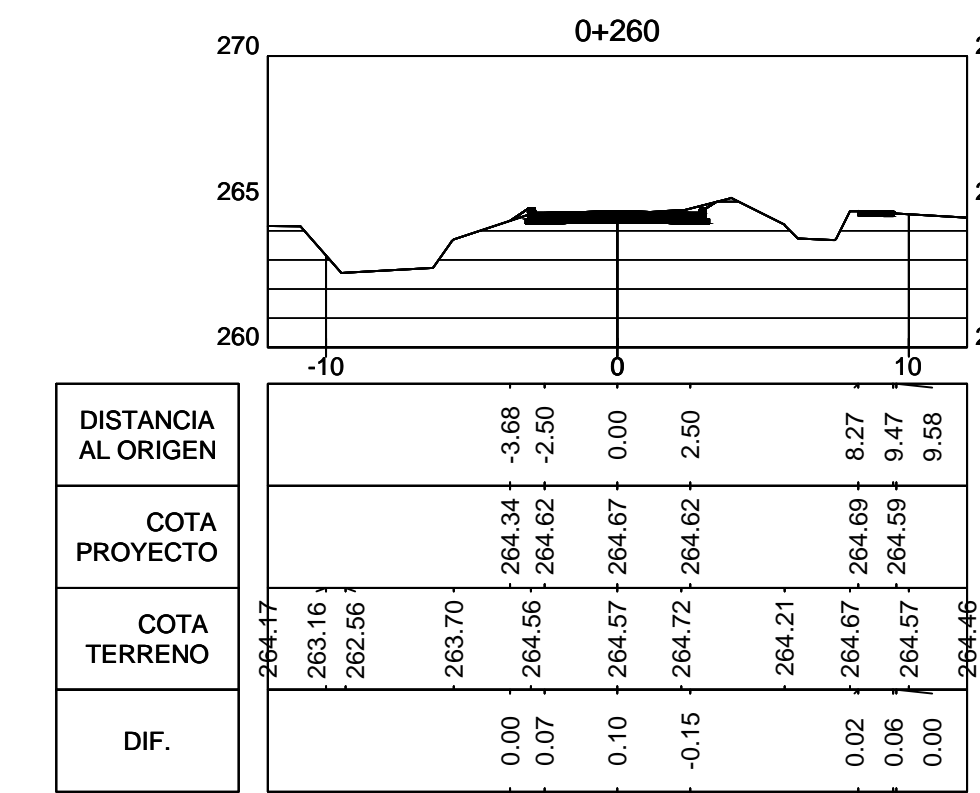
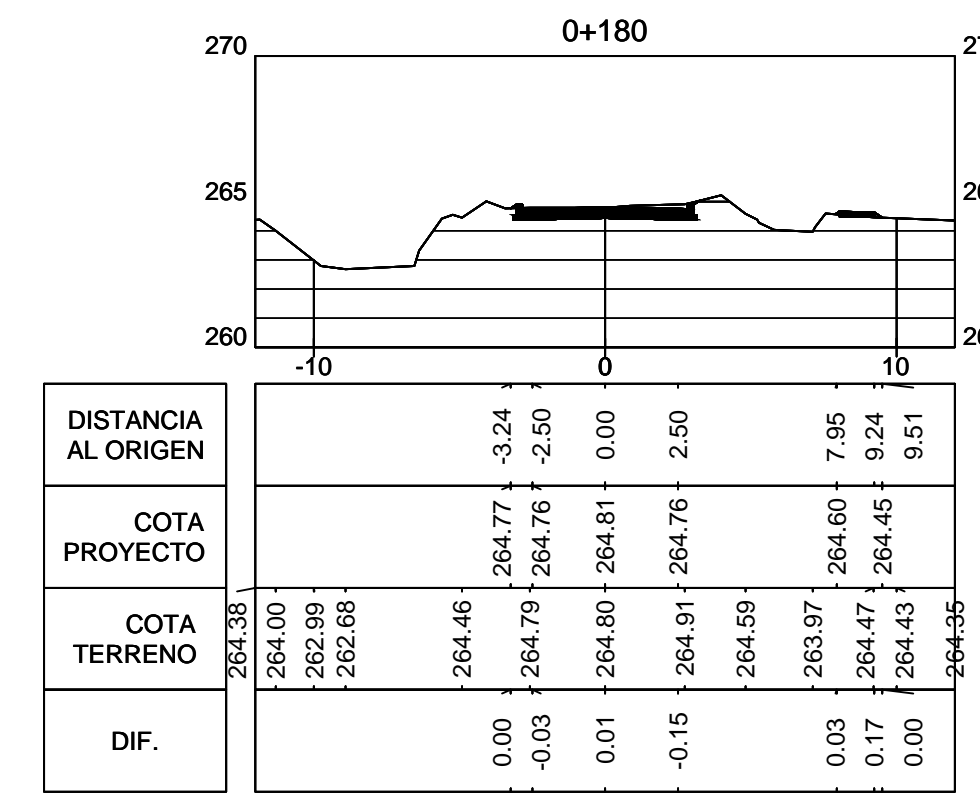
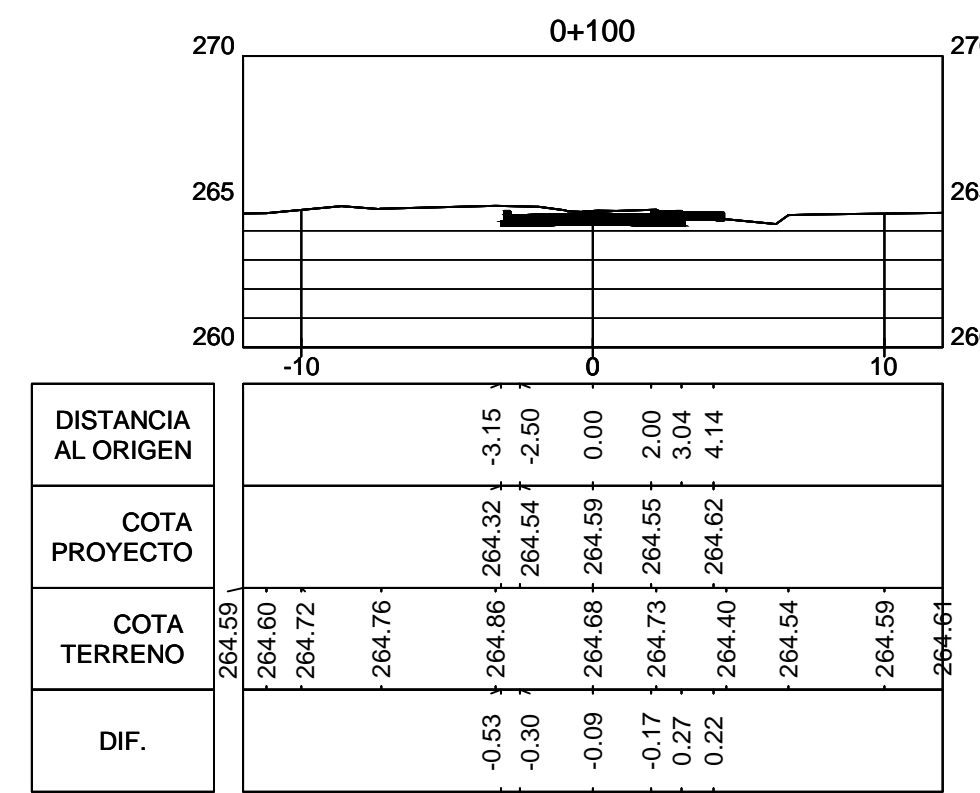
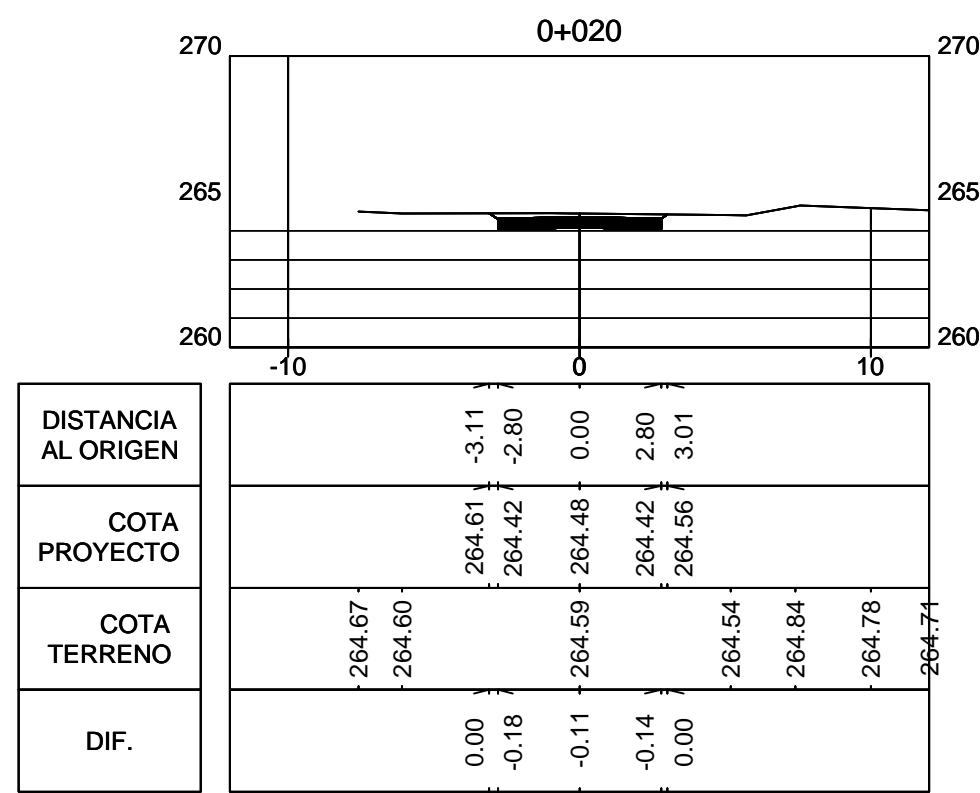
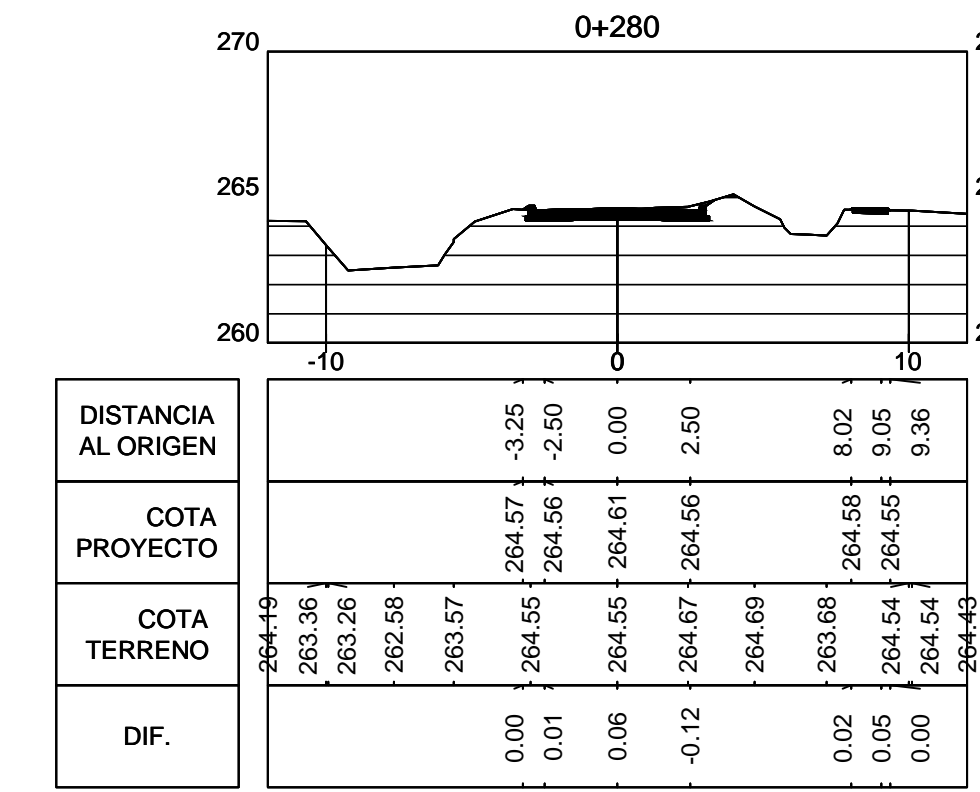
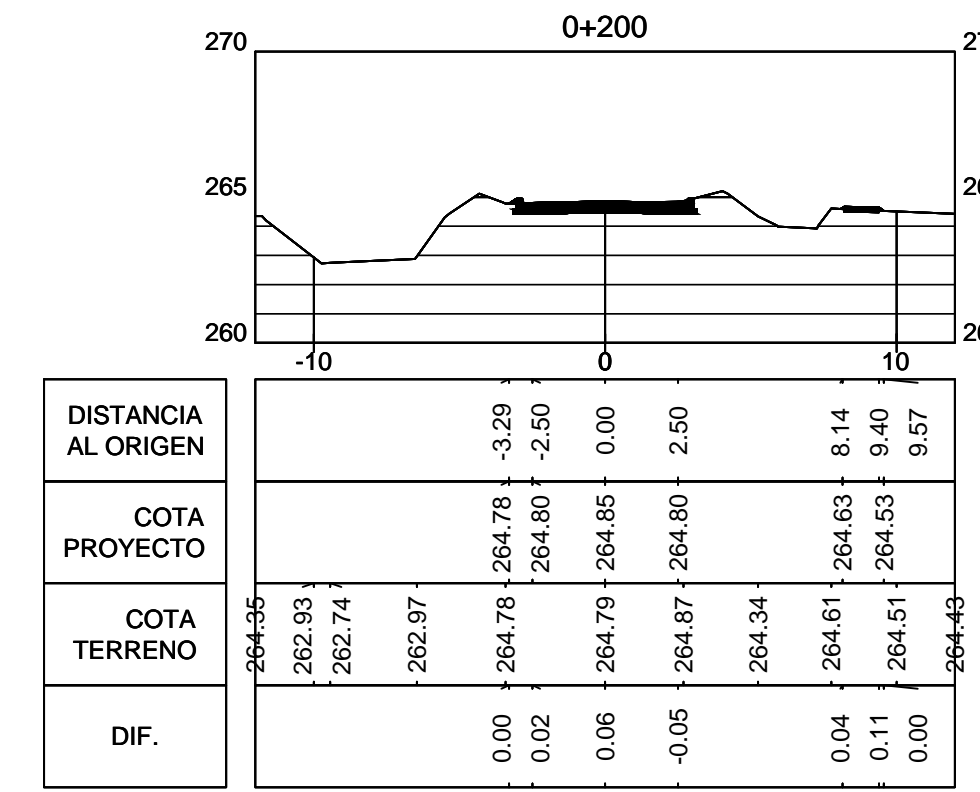
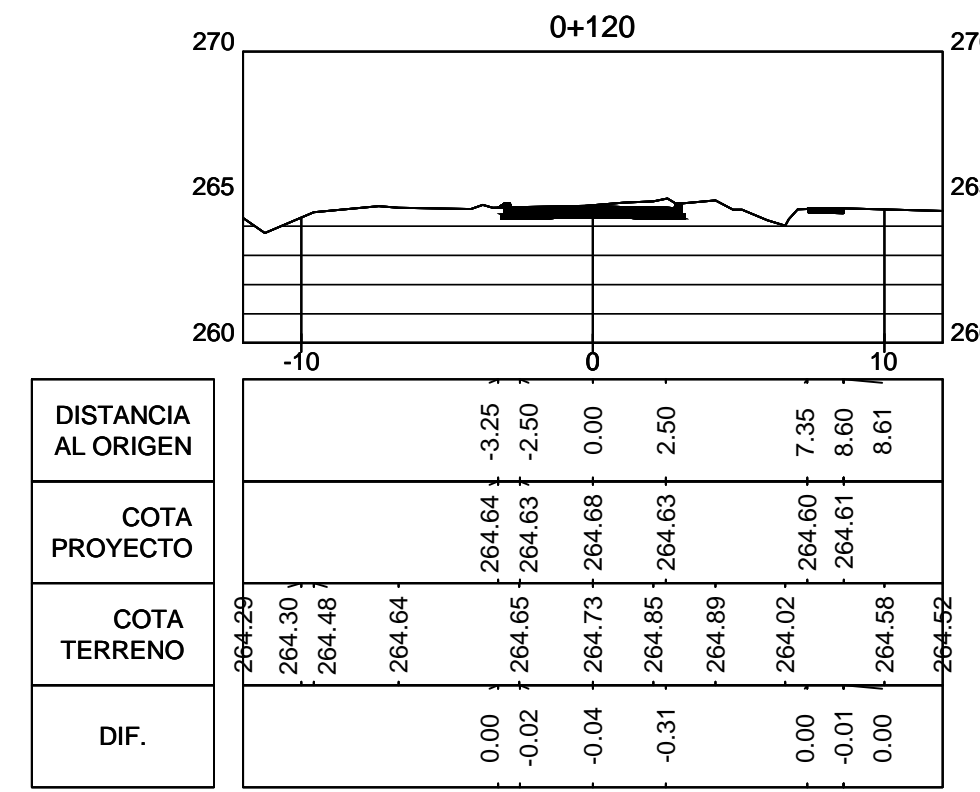
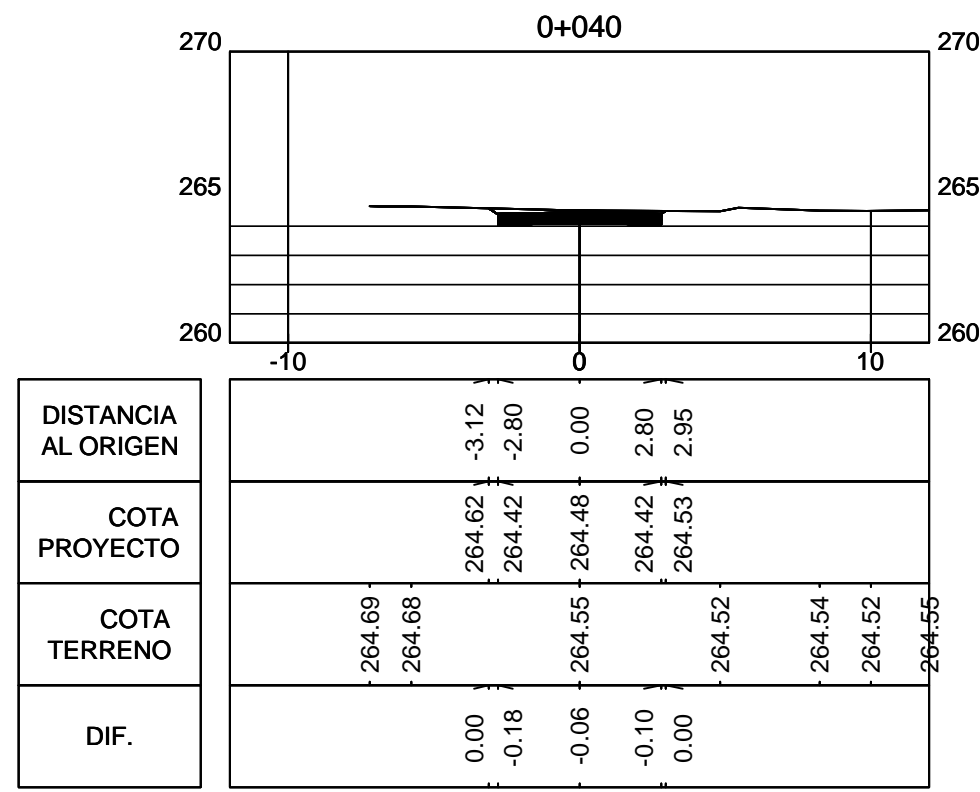
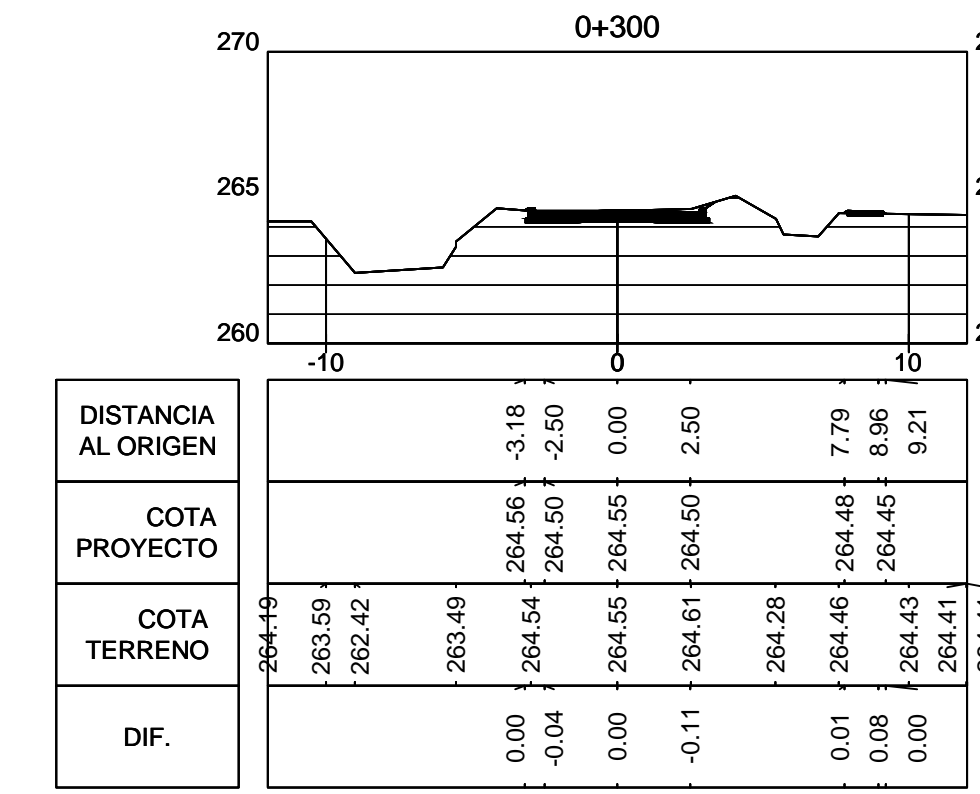
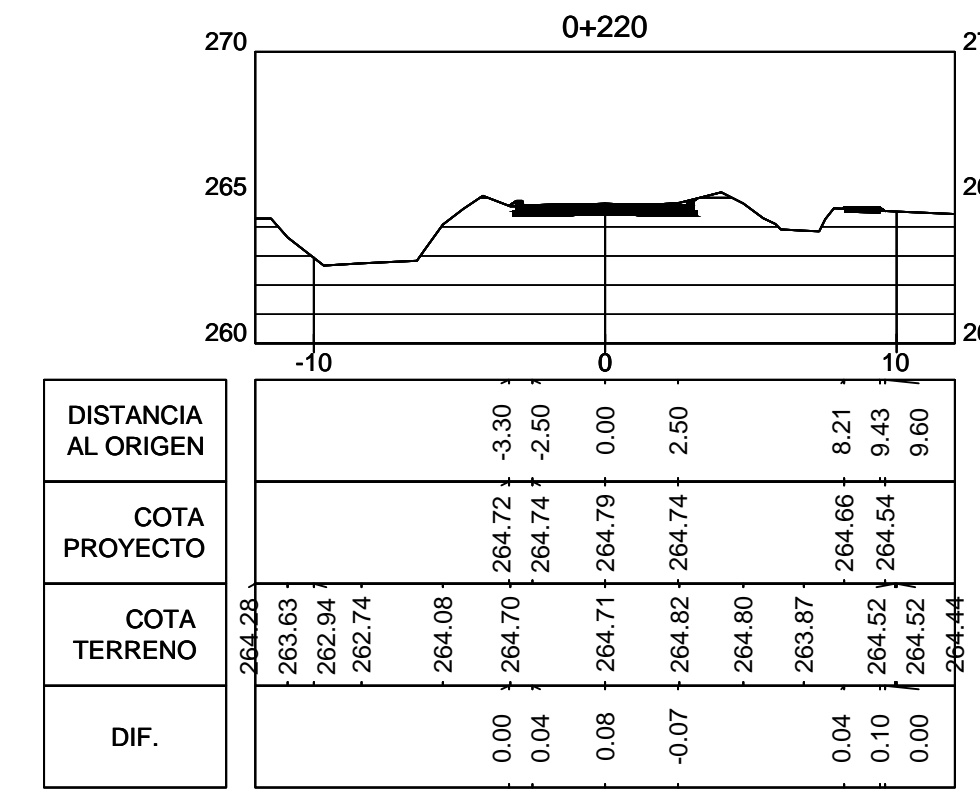
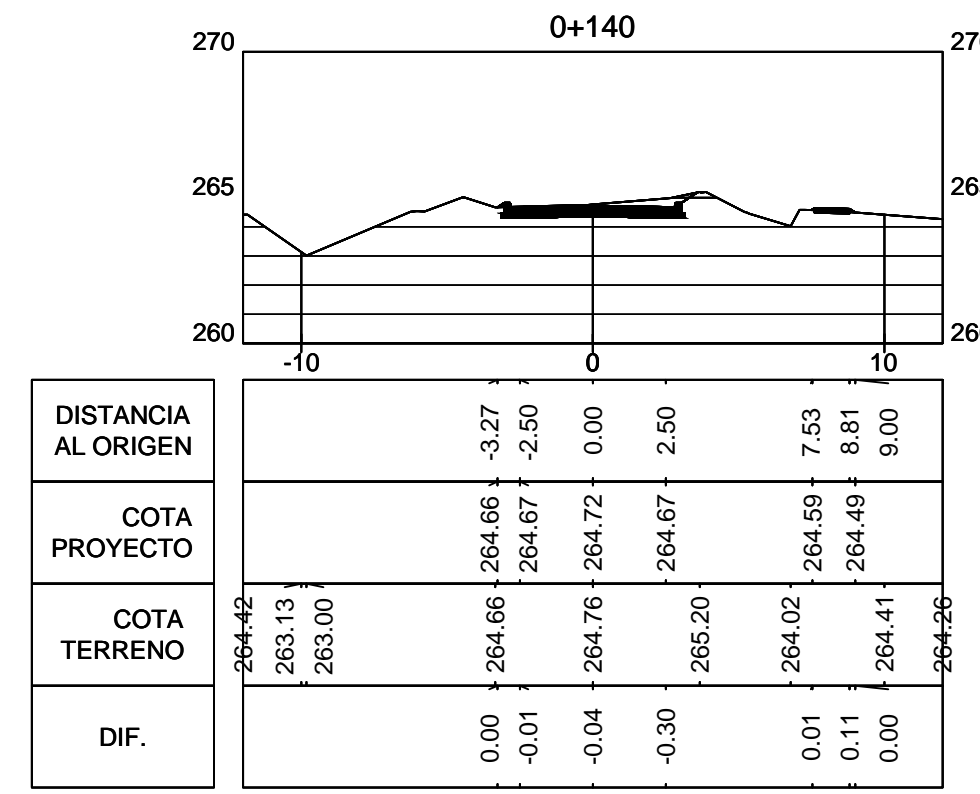
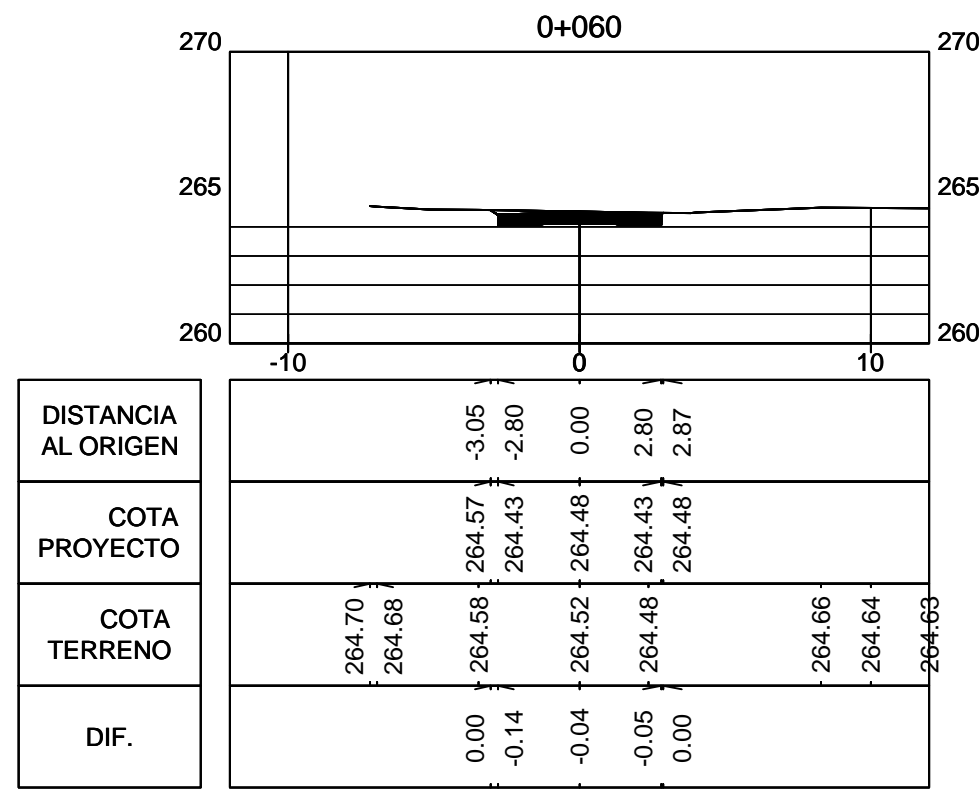


REFERENCIAS:  
 TERRENO EXISTENTE  
 PROYECTO





PROVINCIA DE RÍO NEGRO  
 MINISTERIO DE ECONOMÍA  
 UNIDAD PROVINCIAL DE  
 COORDINACIÓN Y EJECUCIÓN  
 DEL FINANCIAMIENTO EXTERNO

PROGRAMA DE  
 INVERSIONES MUNICIPALES  
 PRESTAMO BID N°2929/OC-AR  
 PLAN INTEGRAL DE CONECTIVIDAD  
 CON CICLOVÍAS - I ETAPA  
 MUNICIPIO DE CIPOLETTI

AREA DE PROYECTOS

SECCIONES TRANSVERSALES  
 PROGRESIVAS 0+000 A 0+300

PLANO N°:  
05

ARCHIVO: AV ILLIA - ST.DWG	REVISIÓN: 00	FECHA: 07/04/2014	HOJA: 01 DE 08	ESCALA: H: 1:250 V: 1:250
-------------------------------	-----------------	----------------------	-------------------	---------------------------------